The Future of GIS: a few thoughts Brofessor Emeritus University of Texas at Dallas

briggs@utdallas.edu www.utdallas.edu/~briggs/personal/futurefrom2015.ppt x (linked under Papers and Presentations)



Thinking about the future

• our <u>only</u> model for the future is the past

- Looking back <u>may</u> be helpful
- and I can look back longer than <u>any</u> of you

Think back as many years as you are looking forward

- change has been both supersonic.... and glacial
- technology is supersonic, people and their institutions more glacial

.....altho. Edison's light-bulb has only just been replaced!

Change is both <u>revolutionary and <u>evolutionary</u></u>

- unexpected and highly disruptive
 - The PC and the iPhone

UT DALLAS

- or continuously compounding
 - The \$ cost of storage (a meg of disk space)
- but the impact of either can be dramatic



Thinking about the future—contd.

Is the pace of change <u>accelerating</u>?

- are we are *gearing-up* for the information age, **or** reaching its climax?
- 200 years for industrial age (1750-1950)
- Only 50 years since Kilby's invention of the integrated circuit (1958)
- you have to get there from here
 - Don't get too carried away
 - Can you envision a realistic path?
- ☞ if I knew the future, I wouldn't be here!
 - I'd be on my own Caribbean island



Whither GIS?—3 topics

- 1. The arrival of analysis
- 2. The updating of data
- 3. The withering of GIS
- ...and I'm not going to talk about
 - Cloud computing
 - Everything mobile
 - Petabytes of memory on your cell phone
 - 1,000GB mobile networks
 - etc.. these are surely coming (or come), or at least something close





The arrival of analysis

The past as a guide to the future

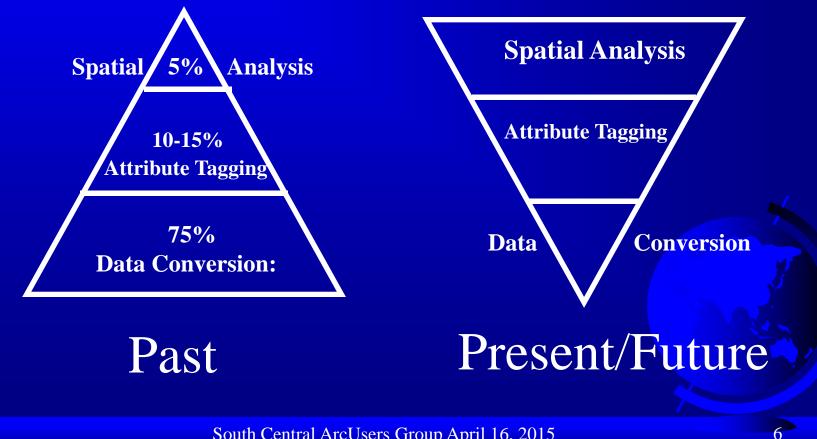
Dominant IT (Information Technology) issues:

- Hardware in the 1970s and 1980s (IBM as monopolist)
- Software in the 1980s and 1990s (Microsoft as monopolist)
- Data in the 2000s and 2010s (Google as monopolist)
 But what about the 2020s and 2030s?

– Analysis in the 2020s (who as monopolist???)



The arrival of analysis



UT DALLAS

The arrival of analysis From Description to Simulation & Modeling

Picture worth a thousand words:

maps & diagrams of how is, or how was

Web portals serve static (outdated?) data sets Visual simulation & virtual reality:

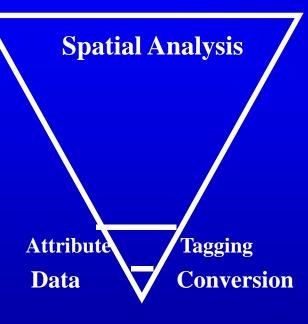
real time display of how is, and how <u>might be</u> -forest fire -freeway traffic flow

Web portals serve continuous, sensor-derived data

Past Iconic models: scaled down reproductions of the real thing Future Symbolic models: based on logical relationships in mathematical or statistical form



The arrival of analysis



UT DALLAS

Not what are traffic conditions <u>now</u> --but what <u>will they be</u> when I get there

Not where is the fire burning <u>now</u> --but where will it be at dawn

Not last night's crime on a map --but where is it most likely tonight

Future We have always wanted these predictions. --getting them is becoming increasingly realistic. From weather forecasting to >>everything forecasting From where it's at to >>where it's going to be at

The Arrival of Analysis

from 2-D description to 4-D interactive modeling

Past

- 2-D flat map displays
- Static representations of some past point in time
- User as observer

Future

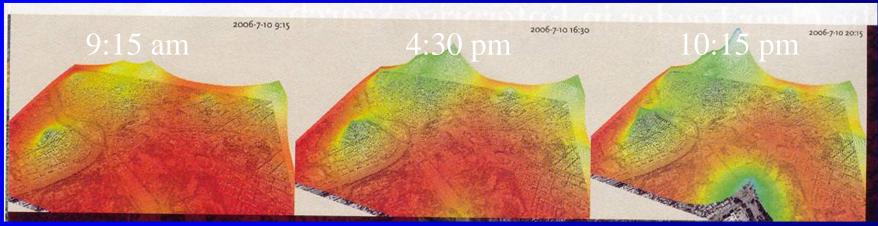
- Effective 3-D visualization
 - integration of CAD and GIS is over
 - Integration of GIS, visualization, and gaming?
- ☞ 4-D incorporation of time: "The time has come for time."
 - Space-time modeling
 - agent-based / cellular automata? Or how?
 - agents (e.g. vehicles, fires or people) interacting over time in a raster (cell)-based environment according to established rules
- User as participant
 - Users (researchers, professionals, the public) interact with the model
 - Participatory GIS: the public as the planner



The Updating of Data the sensored city or the censored city?

- Data no longer created and updated, but continuously derived in (near) real time from automated sensors and existing systems
- from systems supporting organization's daily operations
 - Traffic sensors, security cameras, smart meters, intelligent vehicles, cell phone traffic, tax collection, store check-out systems, etc.
- *•* and from systems supporting individual lifestyles
 - Google searches (e.g. public health and epidemiology)
 - Facebook, twitter, yelp, etc.
 - Web site visits and clicks





Source: The Economist, March 10-16, 2007 p. 20.

Population density (green is high) at different times during the day tracked by cell phone data. (note: cell phone location is constantly tracked by the network to enable calls to be received.) Applications: real time traffic information, transportation planning, taxi-cab location, retail store location, etc., etc..

> ...and the date on this example is nearly 10 years ago! Rome, Italy, July 10, 2006.



Implications for GIS

- Not a question of data <u>shortages</u>, but a concern with being <u>drowned</u> by the deluge
- Not an issues of acquiring data, but of managing and integrating it
 - turning it into useful information

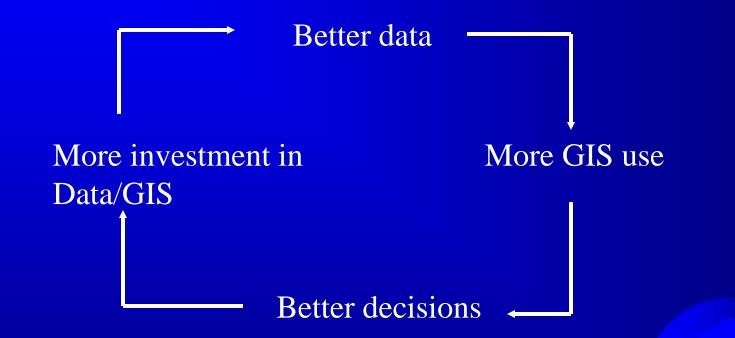
or is this really true?

- Will data availability be:
 - Plentiful and cheap, or
 - In infinite detail, if you can afford it, or
 - Severely curtailed by legal and other controls





Data is plentiful and cheap: *A Virtuous Self Generating System*



Will this model of the past continue into the future? --was the US' leading role in GIS a consequence of public domain data availability (unique to the US)? South Central ArcUsers Group April 16, 2015 13

Data in infinite detail, if you can afford it The private sector clearly taking over the data provision role from government in the US **NAVTEQ replaces TIGER** government a wholesaler of data (e.g. census) with private sector making it usable (at a price) but will data distribution occur via an advertising model? (aka Google) a fee for use model? (aka iTunes) and is there a lesson from the evolution of broadcast and cable From free but limited (the 3 networks) to plentiful and expensive (cable) I is private sector provision a panacea? the case for a public cadaster and national parcel-level THIS NOTE IS IC RULE p./ www.nap.edu/catalog/1178/national-land-parcel-



Data severely curtailed by legal and other controls

- Invasion of privacy through detailed data collection and its pervasive distribution produces a backlash of demand for privacy
 - No call, no spam, no appraisal photos, no red light cameras, no drones: are they the beginning?
- or "Privacy is dead. Get over it."
 - Scott McNeally (CEO of Sun Microsystems, now part of Oracle)
 - and Oracle systems are probably now the world's largest data depository
 - a big policy "yawn" has greeted Eric Snowden's revelations
 - No new policy rules to limit data collection





Microdrone \$21,367 Base Station \$19,424 Video Transmitter \$1,545 Video Receiver \$1,000 Daylight Video \$1,545 Lowlight Video \$3,100 GPS Hold \$1,934

Complete Package \$59,681 From my last lecture at UTD, August 2007



ad. in the *Dallas Morning News* earlier this year (Friday, January 30, 2015)



The data deluge

On balance, a data deluge is likely
– the era of big data



- Remote sensing products increasing relevant
 - Shift in emphasis from vector to raster
 - ♦ a return to the origins of GIS
 - fine time/space/band resolution produces monster files
 - but with immense <u>potential</u> information content
 - Land use change, tree inventories by species, housing counts



Dealing with the data deluge

- The deluge can only be dealt with by automation
 - Again, the arrival of analysis
- Computers <u>act</u> rather than just <u>process</u>
 - Old model: human enters data, computer processes and outputs it, human receives and reacts
 - New model: data from sensors & transducers, computer processes <u>and</u> acts to get job done





Humans design the decision making system

- No longer make the decisions on an on-going basis
 - the driverless car is the model



The withering of GIS:

GIS becomes mainstream:

- 1. Increasingly indistinguishable from mainstream IT
- 2. Embedded in everyday objects
- 3. Practiced by the general public



Increasingly indistinguishable from mainstream IT

- GIS functionality purchased as undifferentiated component of a business application system
 - Nobody <u>wants</u> GIS; they want a solution!
 - outage management for utilities
 - city business package
 - package tracking system (pizza or spare parts)
- GIS simply another module in standard software application development environments and DBMSs
 - VB, C++, Java, Peoplesoft, oracle spatial, etc

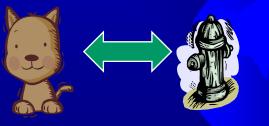


The withering of GIS:

The IT world takes over GIS.... or could GIS take over the IT world?

Could <u>Geography</u> becomes <u>the</u> foundation of data management? Could geographic location become the predominant relation or key field? Certainly more universal than SS number

How else do you relate a dog to a fire hydrant?





gis embedded in everyday objects

Gis/gps embedded in everyday objects

- cell phones
- Car navigation systems
- truck cabs,
- aircraft cockpits







Practiced by the general public: --the general public becomes GIS analysts

Volunteered geographic data

- A faster way to identify new roads?
- Iocation based apps
 - Yelp and a dozen (thousand?) others
- Bloggers as GIS analysts: they know the local scene
 - And Google is bringing free, simplified mapping tools
- Web-based community-driven systems
 - neighborhood crime control : police or citizen?
 - code enforcement: city or citizen?
 - service standards verification (cabs, cafes, hotels): city or user?



Conclusion

Does GIS have a future as GIS? Perhaps not! Name goes but value explodes

<u>briggs@utdallas.edu</u>

http://www.utdallas.edu/~briggs/



and an apology

Sorry if you hoped for answers
 But I hope I've given you some things to think about

briggs@utdallas.edu http://www.utdallas.edu/~briggs/

